

Blodgett Open Space Master and Management Plan

Agenda

Introductions **Meeting Purpose Colorado Springs Open Space** Information **Blodgett Open Space Master and Management Plan Review Concerns** Next steps **Informal Open** House

COLORADO OLYMPIC CITY **USA**




BLODGETT OPEN SPACE MASTER AND MANAGEMENT PLAN

Neighborhood Meeting Jan. 22, 2024

Lonna Thelen Trails, Open Space and Parks (TOPS) Manager

David Deitemeyer Parks Sr. Landscape Architect




Parks, Recreation & Cultural Services

MEETING PURPOSE



- Abundance of neighborhood communication
- Opportunity to share the process
- Opportunity to share what we heard and how the plan was modified
- Engage with project team and City staff



Blodgett Open Space Master and Management Plan

Our park system also enhances the quality of life for our residents by generating local jobs and business opportunities,

making a significant impact on

the Colorado Springs economy.

activity, social interaction, and

Essential for promoting physical overall well-being

Colorado Springs offers incredible parks and recreation opportunities





COLORADO SPRINGS

COLORADO SPRINGS PARK SYSTEM MASTER PLAN



2014 Park system master plan guides the community vision of our Parks, Trails and Open Spaces

Open space – parcel of land set aside to retain land, water, vegetation, historic, cultural, and aesthetic features in their natural or primarily natural state.

These areas provide wildlife habitat, help share healthy growth, maintain scenic vistas, and provide recreational opportunities for the community.

City of Colorado Springs Park System Master Plan



Parks, Recreation, Trails, Open Space & Cultural Services



NATURAL AREA CLASSIFICATION

Open Space

Acreage: 10 acre minimum

<u>Purpose/Function</u>: Protect natural values. These areas may also provide opportunities for nature oriented, outdoor recreation

Management Guidelines: Emphasis is on resource protection. Public use to be determined on a case-by-case basis (Master Plan).

No more than 10% of site area can be dedicated to park uses, including roads, parking, environmental education/interpretation, picnic sites, and visitor support facilities





Colorado Springs Open Spaces

OLYMPIC CITY USA

Austin Bluffs Black Canyon Blodgett **Bluestem Prairie Corral Bluffs** Fishers Canyon High Chaparral Red Rock Canyon Smith Creek Stratton Ute Valley Wild Horse Ranch



Blodgett Open Space Master Plan



PURPOSE OF MASTER PLAN



- Open Space acreage increased
- Balance current and future **recreational needs** of the community with **conservation** of resources
- Establishes a comprehensive longrange plan (15-20 years) of the Open Spaces
- Guide the enhancement and management of the open space
- Establishes an expectation with access, management, community values
- Address public access, wildlife, resource management, public safety, neighborhood concern











PROCESS TIMELINE





Process highlights to date

- 5 Stakeholder meetings
- **4** In-person meetings
- 3 Surveys
- **3** Community-wide work sessions
- 2 Feedback surveys
- 600+ online responses
- 1400+ citizen engagements

BLODGETT OPEN SPACE

Expand and Enhance Wildlife Habitat Areas

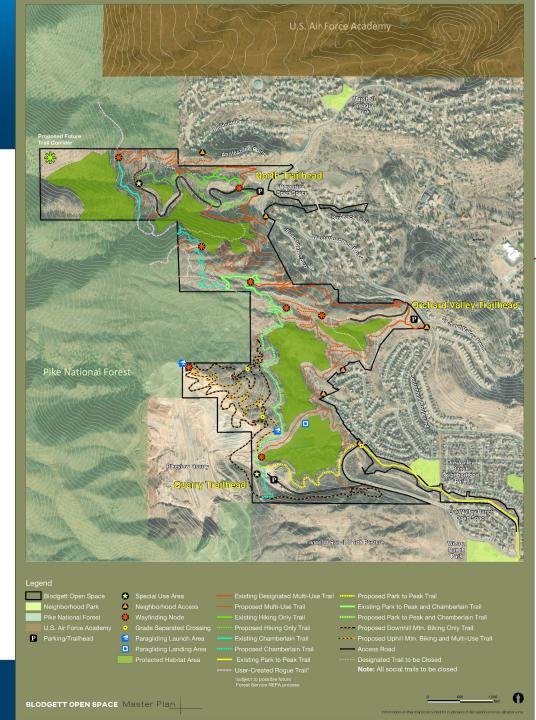
- Manage users with strategically planned trail system
- Expand habitat areas and promote wildlife corridors
- Restoration of habitat area through improved management

Establish a Sustainable Trail System

- 13.7 miles master planned trail
- 11.8 miles closure and restoration
- 22.6% Net reduction of trails (rogue & existing) within the open space

Non-motorized Recreational Use (mileage approximate)

- 9.4 miles of multi-use trail
- 0.5 miles of multi-use trail with uphill bike only
- 2.7 miles of Directional downhill bike trail
- 1.1 miles of Hiking only trail
- Paragliding access, programming area, track chair access



BLODGETT OPEN SPACE

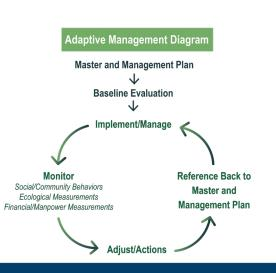
Designate, Enhance and Improve Access

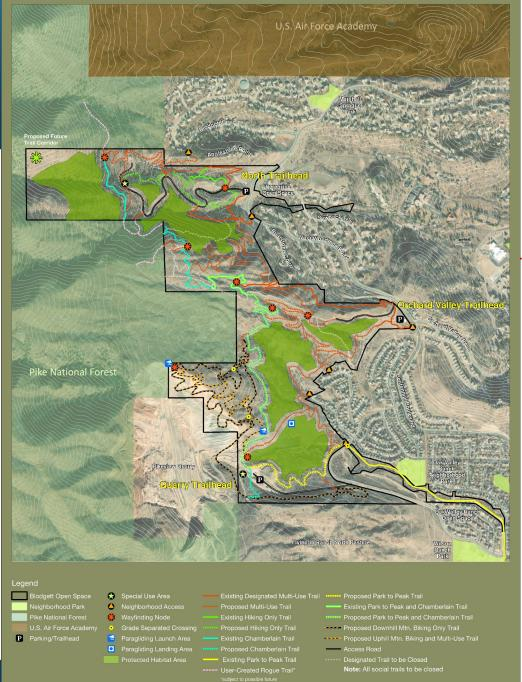
- Open space amenities
 - Trailheads
 - Neighborhood access
 - Trails
 - Interpretative
 - Wayfinding/Signage
- Regional connectivity
 - USFS preferred alternative plan
 - Connectivity to other Parks and Open Spaces

Holistic and Adaptative Approach with the Management Plan

- Habitat enhancement, resource protection
- Forest health and noxious weeds
- Adapt to changing conditions, impact and trends

Blodgett Open Space Master and Management Plan





BLODGETT OPEN SPACE Master Plan

feet ()





Robust engagement

We appreciate your time and effort to provide input on Blodgett Open Space

Grateful for the community sharing their ideas, thoughts, and concerns

Acknowledge differing of opinions and the plan represents balanced approach

The community's feedback shaped the Plan

The Latest "By the Numbers":

- 1400 + citizen engagement
- 160 participants at October 17th workshop
- 299 survey responses in 30-day period
- 96 emails

WHAT WE HEARD

Common Concerns (no particular order)

- 1. Public Communication of Master Plan Process
- 2. Traffic Impacts
- 3. Fire Evacuation
- 4. Turning Blodgett into Theme Park
- 5. Impacts on Property Values
- 6. Security and Crime, Trailhead Management
- 7. Trailheads/Parking
- 8. Trails
- 9. Wildlife



Public Communication of Master Plan Process

- Too fast of a process
- Too slow of a process
- Not enough public outreach nor clear communication from City



Addressing the Concern Process

- Following recommendations of International Association for Public Participation (IAP2)
- Our planning process set March 2023 through March 2024
- -Extended 1 month to review and address additional comments

Communication/Outreach

- Consistent outreach process included:
- Social Media, Next Door, and media coverage
- -Trailhead kiosk flyers
- -Stakeholder outreach, word of mouth
- -Email list communication
- -TOPS Working committee and Parks Advisory Board Updates

High numbers of participation throughout process represented strong engagement



WHAT WE HEARD

Traffic Impacts

- Increase in use
- More congestion
- Speeding in neighborhoods

-Proposed 4-way Stop at Woodmen/Centennial and Orchard Valley

Fire Evacuation

- Evacuation details
- Increase in use impacts evacuation





WHAT WE HEARD

Addressing the Concern Traffic Impacts

- Open Space use for the community
- Sustainably accommodate increase in open space use and impact
- Plan creates dispersed Open Space access
- Collaborate with Traffic Engineering and Police Department for issues outside open space
- Removed proposed 4-way stop with this Plan

Fire Evacuation

- Blodgett Master and Management Plan guides the use and management of the open space over the next 15-20 years.
- Collaborate with Fire Department
- Community Wildfire Protection Plan
- Master Plan recommends fire mitigation to reduce risk
- Rangers can close the park, limit access in emergencies, and proactive closure as needed

Colorado Springs Wildfire Ready https://www.coswildfireready.org/



Turning Blodgett into Theme Park

- Bike Park at Quarry concerns
- Turning into an attraction
- Paragliding

Property Values

-Impact property values

-Over developing a natural area



WHAT WE HEARD



Addressed in Plan Theme Park

- NO BIKE PARK WITH THIS PLAN. Bike Park concept would be discussed in a future planning process
- Bike-only and hiking only trails are included within the plan
- Open space limited to passive recreational use
- Priority in resource conservation
- Paragliding low-impact, non- motorized, fabric wing. Information added to plan
- Paragliding landing areas eliminated from neighborhood parks

Property Values

- Studied released in 2017 by the Trust for Public Land
- Parks in Colorado Springs raised the value of nearby residential properties by \$502 million

Economic Benefits of Parks

<u>coloradosprings.gov/parks/page/</u> <u>economic-benefits-parks</u>



Security, Crime, & Trailhead Management

- Address issue before more people come to open space
- Make more of a priority to address
- Increase in use and visitation
- Too much parking, no enforcement





Addressed in Plan Management related

- Parks Staff does not have enforcement capabilities
- Work with CSPD and HOA's
- Consider security patrols at key times
- CSPD security audit of trailheads
- Gate closure management
 - -All Open Space Parking behind gates -Consider earlier gate closures

Site Improvements *

- Strategic site design to mitigate issues
- Site improvements may include: nighttime closure gates, lighting, increased visibility
- Site improvements may consider: automated gates and cameras
- Phased implementation of new parking stalls

* Improvements subject to available funding



WHAT WE HEARD

CONNECT WITH THE CITY



GoCOS

Website: https://coloradosprings.gov/gocos Get the App: Search GoCOS

Citizen reporting

- Maintenance issues and concerns,
- Management concerns
- Trail safety concerns

Non-emergency Police 719-444-7000

- Crime reporting
- Public safety concerns

GoCOS Communication

GoCOS!

To report an issue or contact a city department, fill out the form below.

GoCOS!

Submit Questions, Requests, or Concerns If this is an emergency, please call 911.

Search...

Pothole

Report a pothole on City streets. Public Works will prioritize the repair with planned roadway maintenance and get you back to smooth travels!

llegal Camps

Living in your vehicle is not a crime, please do not initiate a request unless there is a parking issue associated with the vehicle. If you are reporting an issue regarding RV camping, please call the CSPD nonemergency number, 719-444-7000.

Traffic Issues

Bikes, pedestrian lights and crossings, traffic signs/signals/markings, traffic timing, neighborhood traffic calming, etc.

Neighborhood Services

Code Enforcement Complaints, Neighborhood Cleanup Program, Zoning and Land Use Information, Homelessness Prevention and Response

Graffiti

Report graffiti anywhere in the city. You may also attach a picture

Roads and Sidewalks

Streetlights/Power Outage/Water Main Break/Other Utilities Streetlights, power outages, and water main breaks are the responsibility of Colorado Springs Utilities. If this is a police, fire, medical or other emergency, please call 911. Call 448-4800 for all other utility emergencies.

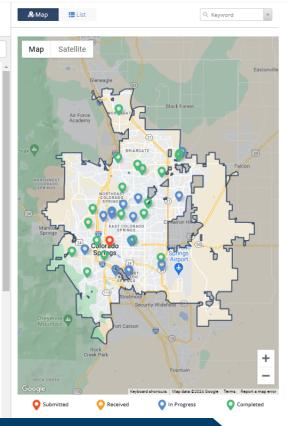
>

Water & Stormwater

Broken Sprinkler/Watering Issues, Stormwater Questions, Spills and Illegal Dumping into Creeks

Parks, Recreation and Cultural Services

Adopt-A-Park/Trail, Cultural Services, Park or Trail Maintenance, Volunteer, Pikes Peak, Sports, Special Events



19

Trailheads/Parking

- Too much parking provided
- Parking will create issues
- Parking in neighborhoods, in front of houses
- Not enough parking



Addressed in Plan

Management Related

- Move parking amenities internal to open space, all parking behind closure gates
- Focus to reduce on-street parking and neighborhood impacts
- Consider public access to Pike National Forest and Blodgett Peak
- Trailhead management strategies

Site Improvements

- Parking lot locations: disperse trailhead locations to reduce impact from single point of access
- Phases implementation to increase as needed over time
- Neighborhood access points for easy neighborhood access (Will not promote as trailhead for Blodgett Open Space)



Park Property	Size (approximate)	Designated Parking	Parking Ratio (stalls per 10 ac)
Blodgett OS	384 acres	24 spaces *	0.4
Bluestem Prairie OS	650 acres	15 spaces *	0.2
High Chaparral OS	54 acres	9 *	1.6
North Cheyenne Canon	1325 acres	398 *	3.0
Palmer Park	730 acres	391 *	5.4
Red Rock Canyon OS (and Bear Creek Cañon Park – High Drive)	2495 acres (1474 acres RRC and 748 BCC)	430	1.7
Stratton OS	318 acres	73 *	2.3
Ute Valley	538 acres (corrected)	77 *	1.4 (corrected)

* Indicates open space visitor parking also occurs outside designated trailheads, in neighborhoods, on public streets, adjacent schools and businesses and in undesignated parking areas.

Property Name: Green highlight represents open space adjacent to Pike National Forest, where the Colorado Springs Park Property and parking areas are used for USFS trails and public access.



OPEN SPACE PARKING ANALYSIS

Park Property	Size (approximate)	Designated Parking 116 (Phase 1)	Parking Ratio (stalls per 10 ac) 3.0
Blodgett OS	384 acres	246 (phase 3)	6.4
Bluestem Prairie OS	650 acres	15 spaces *	0.2
High Chaparral OS	54 acres	9 *	1.6
North Cheyenne Canon	1325 acres	398 *	3.0
Palmer Park	730 acres	391 *	5.4
Red Rock Canyon OS (and Bear Creek Cañon Park – High Drive)	2495 acres (1474 acres RRC and 748 BCC)	430	1.7
Stratton OS	318 acres	73 *	2.3
Ute Valley	538 acres (corrected)	77 *	1.4 (corrected)

* Indicates open space visitor parking also occurs outside designated trailheads, in neighborhoods, on public streets, adjacent schools and businesses and in undesignated parking areas.

Property Name: Green highlight represents open space adjacent to Pike National Forest, where the Colorado Springs Park Property and parking areas are used for USFS trails and public access.



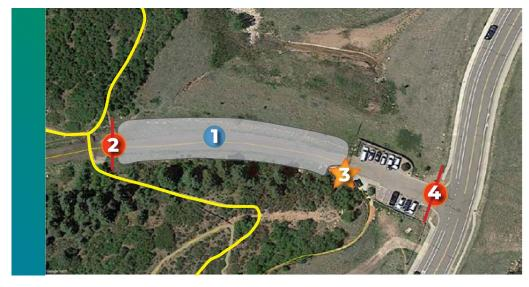
OPEN SPACE PARKING ANALYSIS

North Trailhead



North Trailhead

- Enlarge to 51 stalls total
- ALL Open Space parking within designated parking lot
 Improve safety on Woodmen Rd and bike lane
 ALL legal parking stalls behind nighttime closure gate
 Any additional parking would require public process



North Trailhead

- Potential future parking spaces. Includes Utilities access, landscape islands and possible retaining walls.
- 2. Utilities Access Gate
- 3. Trailhead Amenities: Restroom, Signage, Map
- 4. Nighttime Closure Gate



TRAILHEADS MODIFICATIONS

Orchard Valley Trailhead

As presented October 17, 2023



Orchard Valley Trailhead

Orchard Valley Trailhead

- Future parking spaces. Includes landscape islands and landscape berm
- 2. Telecommunications Access Gate
- 3. Landscaped Berm
- 4. Current Parking and Future Restoration Area
- 5. Interim Trailhead Amenities
- 6. Trailhead Amenities: Restroom, Signage, Map
- 7. 4-way stop and Nighttime Closure Gate

Addressed in Plan Orchard Valley Trailhead

- Went from 45 stalls to 15 stalls
- Eliminated the 4-way stop on Woodmen Road
- Adjusted Location of Trailhead Amenities (toilet)
- Relocation of a trailhead to lower level and access to Woodmen road would require an additional public process



Orchard Valley Trailhead

- Existing Parking with up to 2 additional spaces
- Nighttime Closure Gate
- Telecommunications Access Gate
- Trailhead Amenities: Restroom, Signage, Maps
- Potential future trailhead area includes landscape islands and landscape berms - subject to additional public process
- Potential Future Trailhead Driveway and Nighttime Closure Gate - subject to additional public process

Toilet Placement

- Relocated the toilet location
- Necessary visitor amenity, alleviates other public health concerns



TRAILHEADS MODIFICATIONS

Quarry Trailhead



New Quarry Trailhead

- 1. New Trailhead with parking up to 250 spaces
- 2. Location accesses new southern areas of BOS and possible future bike park.
- 3. Possible "pre-leash walk" dog run area.
- 4. Nighttime gate at Allegheny when BOS is closed.
- 5. Distance from Allegheny Drive may discourage nighttime nefarious activities.
- 6. Trailhead is removed from neighborhoods.
- 7. Possible use of existing building for regional trailhead/interpretive center or parks maintenance use or future bike park support.
- 8. Trail system connections needed.

Addressed in Plan Orchard Valley Trailhead

- Went from 250 stalls to 180 stalls
- Phased implementation approach
 - Start at 50, then increases based on indicators to 180
- Postponing consideration of Pre-hike Dog Run and Nature Based Playground
- Further expansion beyond 180 stalls would require an additional public process

Orchard Valley Trailhead

- As Shown in Public Review Plan Jan 19, 2024



Quarry Trailhead

- 1. Quarry Access Gate
- Trailhead Amenities: Restroom, Signage, Maps
- 3. Limit of public vehicle gate
- Initial Parking Area includes landscape islands
- 5. Potential Future Parking Expansion
- 6. Nighttime Closure Gate at Allegheny



TRAILHEADS MODIFICATIONS

<u>Concern/Feedback</u> *Trails*

- Maintenance and safety concerns
- Keep trail difficulty
- -Not enough hiking
- -Too much bike influence

WHAT WE HEARD



Addressed in Plan Management Related

- Sustainable Master Planned trail system
- Balance Wildlife and resource conservation
- Improve user experience and safety, reduce maintenance costs/needs
- Adaptive management strategies to address changes, issues and use impacts

Site Improvements

- Sustainable and resilient trail system professionally designed, built and managed
- Incorporate Single-Use Trails for experience and safety reasons (generated from public process)
- Incorporate "Difficult" rated trails
- Provide trail experiences for all levels and abilities



adettDrive	the second s	
Proposed Future Trail Corridor	Trail Type	Estimated Trail Mileage
Anglestone Polity	Master Plan Recommended Systen	n Trails
41×	(excludes roads)	13.7 miles
	Multi-use Trails	9.9 miles
Copen Space	Hiking-only Trails	1.1 miles
	Downhill Biking-only Trails	2.7 miles
Pike National Forest	Downline Diking Only Hais	Anagement Relate - Parks Department god multi-use trails for com
Plication Granty Quarry Traillinger	Oak Valley Bindshood Patk Oak Valley Bindshood Patk Orak Valley Bindshood Patk Orak Valley Bindshood Patk	

- Blodgett Open Space Neighborhood Park Pike National Forest U.S. Air Force Academy . • Grade Separated Crossing
- P Parking/Trailhead

😒 Special Use Area

Neighborhood Access 🔲 Wayfinding Node Paragliding Launch Area

- Proposed Downhill Mtn. Biking Only Trail Proposed Uphill Mtn. Biking and Multi-Use Trail
- Access Road
- Note: All social trails to be closed

Estimated Trail Mileage	Estimated Travel Time
13.7 miles	
9.9 miles	
1.1 miles	travel time at 3-4 miles/hour 22 to 16.5 minutes
2.7 miles	travel time at 15-20 miles/hour 10.8 to 8.1 minutes

ed

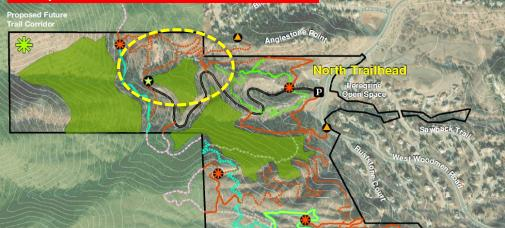
oal to provide non-motorized, nmunity





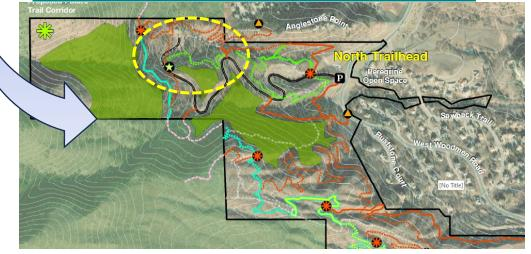
Hiking Only Trails

As presented October 17, 2023



Hiking Only Trails

- As Shown in Public Review Plan Jan 19, 2024



Addressed in Plan Hiking Only Trails

- Increased Hiking Only Trails by 17% in north area
- Consideration of time spent on trail
- Multi-use with up-hill bike only trail
- Future opportunity to consider hiking only trail to Blodgett Peak with USFS NEPA Analysis

Bike Only Trails


- Bike-only trails seek to reduce trail user conflict on multi use trails, addressing major concern we heard
- Strong support from community for bike only trails



WHAT WE HEARD

Wildlife

- Keep undeveloped
- Impacts to Wildlife with more use
- More studies needed before moving forward



Addressed in Plan Management Related

- Plan reflects community's strong commitment to habitat protection
- Continue and enhance monitoring and survey program
- Adaptive management strategies
- If impacts arise, implement:
 - Seasonal trail closures
 - Restricting dog use from open space
 - Closing trails, limiting public access

Site Improvements

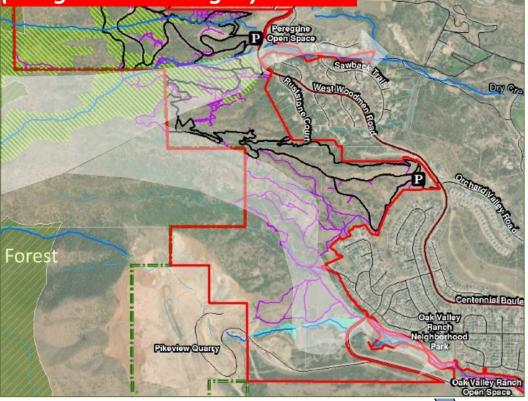
- Integrate two wildlife corridors and expanded/enhanced habitat areas
- Restore open space / habitat areas
- Establish a sustainable trail system
- Reduced Master Plan Trails plan by 1.5%
- Closure of 11.8 miles of unsustainable trails (existing and rogue). Overall reduction of trails by 22.5%



WHAT WE HEARD

Wildlife Corridor and existing trail (designated and rogue) network

WHAT WE HEARD



Wildlife Corridor and Proposed Master Plan Trail Network







NEXT STEPS



Coloradosprings.gov/BlodgettMasterPlan

Online comment card

Open until Feb 18, 2024

Additional Public Meetings

TOPS Working Committee

- March 6th, 2024,
- and April 3rd, 2024 Public Comment Opportunity

Parks Advisory Board Presentation

March 14th, 2024

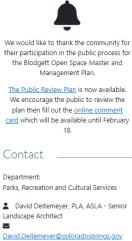
Parks Advisory Board Final Approval

- April 11th, 2024
- Public Comment Opportunity

Upcoming Public Engagement

Stay Informed

Home





In Progress



Contact				
Department:	ABOUT	BACKGROUND	MASTER AND MANAGEMENT PLAN PROCESS	FAQS
Parks, Recreation and Cultural Services	PUBLIC ENGAGEMENT OPPORTUNITIES FUNDING			
David Deitemeyer, PLA, ASLA - Senior Landscape Architect				
David.Deitemeyer@coloradosprings.gov	Upcoming opportunities			
Important Dates	Public Revi	ew Plan		
Master and Management Plan Process Project Schedule • Spring 2023- Spring 2024	View the Public Review Master and Management Plan View the Appendix			
	Once you have read the Public Review Master and Management Plan, we encourage you to fill out the online comment card which will be available until February 18. Please limit one response per person.			
Plan Implementation As project funds are available 	TAKE THE	SURVEY		
/	Blodge	tt Neighborh	ood Focus Meeting	
	• Time: 5	Nonday, Jan. 22, 2024 :30-6:30 p.m. n: Trace Church (5805 N	/ark Dabling Blvd.)	
	Previous Engagement			

Materials from October 17th Community Work Session



